VEGETATION ON THE RAILWAY-LINE EMBANKMENT AT TARNÓW

BEATA FORNAL-PIENIAK, CZESŁAW WYSOCKI

Department of Environmental Protection, Faculty of Horticulture and Landscape Architecture, Warsaw University of Life Sciences – SGGW, Nowoursynowska Str. 159, 02-787 Warsaw, Poland; e-mail: fornalb@op.pl

Abstract

Fornal-Pieniak B., Wysocki Cz.: Vegetation on the railway-line embankment at Tarnów. Ekológia (Bratislava), Vol. 30, No. 4, p. 414–421, 2011.

Vegetation grows on many types of habitats, with some preferring rich, wet soil, while others occur on poor and dry sites. Mostly vegetation diversity depends on environmental elements and human activities. Syn-anthropical vegetation is common on transformed or artificial areas such as embankments along railway lines. The main aim of the article is to characterize the vegetation on the embankment beside the Tarnów railway-line.

Key words: vegetation, embankment railway line, Tarnów, Poland

Introduction

Diversity of vegetation depends on the plant's ecological amplitude, propagation, environmental condition and human activity. Moreover, plant species migrate from surrounding ecosystems. Syn-anthropical plants mainly occur on areas with anthropic influences, such as on the artificial embankments created along railway lines by humans (Kryszak et al., 2006). Plants, which prefer light and a dry-site most commonly grow beside railway lines (Święs, Majkut, 2006). The main aim of the article is to characterize the plant species on embankments beside the Tarnów railway-line.

Material and methods

This research was carried out in 2008 and 2010. In both years, 100 phyto-sociological records were instituted on the embankment along the railway line for a distance of 5 km distance from Tarnów. Each was 25 m² and Braun-Blanquet's 1951 methodology was utilized in this study. Tarnów forms part of the Sandomierska basin, according to the 1993 geobotanical division of Matuszkiewicz. The railway line here is located in the southern part of Tarnów (in the Kraków-Rzeszów direction) (Fig. 1) The last train to Reszow or Cracow ran in 2000. Plant species

Baltic Sea



Slovakia

Fig. 1. Localization of Tarnów town (Poland).

were grouped within the phyto-sociological system of Matuszkiewicz (2001). The life-form division of plants was recorded according to Raunkiaer (1934)¹, and the classification of species from the viewpoint of environmental condition (in %) was as in Ellenberg et al. (1992). Herein, L = light index, F = moisture index, R = acidity index, and N = the nitrogen index.

Results

In this study area, there were plants from all 8 syn-taxonomic classes with companion species in the herb layer. The following plants from syn-anthropical, semi-natural and natural communities were identified; *Stellarietea mediae*, *Epilobietea angustifolii*, *Agropyretea in*-

¹ Phanerophytes, phanerogamous plants with renewable buds located on the shoots more than 25 cm above the ground level; hemi-cryptophytes, hemi-cryptogamous plants with buds and shoots located directly above the ground, geophytes (buds within the soil, often with storage organs; chamaephytes, herbs with buds above the ground and therophytes, annual plants that survive hostile times – drought or low temperatures, in the form of seeds

T a b l e 1. Plant species which occurring on embankment along railway lines.

Plant species	Syntaxono mic class	Phytosociological constancy
Melilotus alba	Artemisietea vulgaris	V
Melilotus officinalis	Artemisietea vulgaris	IV
Tanacetum vulgare	Artemisietea vulgaris	III
Rubus caesius	Artemisietea vulgaris	II
Artemisia vulgaris	Artemisietea vulgaris	I
Ballota nigra	Artemisietea vulgaris	I
Cichorium intybus	Artemisietea vulgaris	I
Cirsium arvense	Artemisietea vulgaris	I
Echium vulgare	Artemisietea vulgaris	I
Geranium robertianum	Artemisietea vulgaris	I
Linaria vulgaris	Artemisietea vulgaris	I
Oenothera biennis	Artemisietea vulgaris	II
Arctium lappa	Artemisietea vulgaris	+
Artemisia absinthium	Artemisietea vulgaris	+
Melandrium album	Artemisietea vulgaris	+
Achillea millefolium	Molinio-Arrhenateretea	III
Dactylis glomerata	Molinio-Arrhenateretea	II
Taraxacum officinale	Molinio-Arrhenateretea	II
Trifolium repens	Molinio-Arrhenateretea	II
Daucus carota	Molinio-Arrhenateretea	I
Trifolium pratense	Molinio-Arrhenateretea	I
Geranium pratense	Molinio-Arrhenateretea	+
Calamagrostis epigejos	Epilobietea angustifolii	II
Verbascum nigrum	Epilobietea angustifolii	II
Convolvulus arvensis	Agropyretea intermedio-repentis	II
Equisetum arvense	Agropyretea intermedio-repentis	I
Pinus sylvestris	Vaccinio-Piceetea	I
Vicia tetrasperma	Stellarietea mediae	I
Silene vulgaris	Stellarietea mediae	+
Rumex acetosella	Koelerio glaucae-Corynephoretea canescentis	III
Populus alba	Salicetea purpureae	I
Rosa canina	Rhamno-Prunetea	+
Plantago major	companion species	II
Hypericum perforatum	companion species	I
Thymus pulegioides	companion species	I

termedio-repentis, Molinio-Arrhenatheretea, Koelerio glaucae-Corynephoretea canescentis, Rhamno-Prunetea, Vaccinio-Piceetea and Salicetea purpureae. This syn-anthropic community consisted mostly of 14 Artemisietea vulgari plant species, including Melilotus alba, M. of-

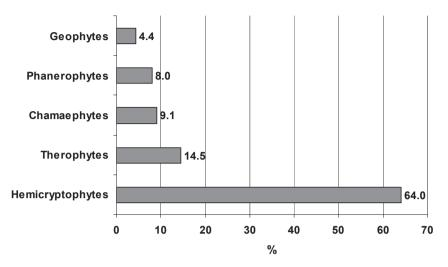


Fig. 2. Percentage cover of plants according to life-forms.

ficinalis, Tanacetum vulgare and *Artemisia vulgaris* (Table 1). However, of these, *Melilotus alba* and *M. officinalis* provided the highest frequency in the entire vegetation.

The five living plant-forms identified were hemi-cryptophytes, therophytes, phanerophytes, chamaephytes and geophytes. It was further noted that the *Melilotus officinalis*, *Echium vulgare*, *Oenothera biennis*, *Calamagrostis epigejos* and *Plantago major* species of hemi-cryptophytes dominated the embankment along the railway linr. The 64% hemicryptophytes cover was the highest in this study area. The therophytes present were mostly common plant species in the *Artemisietea vulgaris* class, and these included *Geranium robertianum*. Chamaephytes (9.1), phanerophytes (8%) and geophytes (4.4%) registered the lowest cover of the five living plant forms identified along the railway line. The Phanerophytes were represented by *Pinus sylvestris*, *Populus alba* and *Rosa canina* (Fig. 2).

Most plants found on these examined embankments exhibited considerable requirements regarding lighting factors, and they preferred fresh sites with soils characterized by a neutral reaction (X-index value) and neutral nitrogen availability (X-index value).

Full and moderate light-requiring plants dominated along the railway line, with a 7, 8 or 9 index value. These included *Melilotus officinalis*, *Daucus carota*, *Trifolium repens*, *Oenotherea biennis*, and *Achillea millefolium* (Fig. 3).

Plants which preferred shady sites had the lowest cover in the herb layer, with a 1, 2 or 3 index value. The identified vegetation on the embankments consisted mainly of plant species which prefer a fresh site (23.5%), where *Achillea millefolium*, *Ballota nigra*, *Dactylis glomerata* and *Vicia tetrasperma* were noted (Fig. 4).

Plants neutral in acidity and nitrogen index dominated this study area (Figs 5, 6). The percentage coverage of the neutral plant species, including *Artemisia vulgaris*, *Ballota nigra*, *Calamagrostis epigejo* and *Echium vulgare*, had the highest acidity index along the railway-line

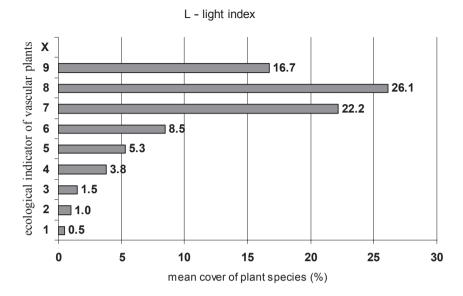
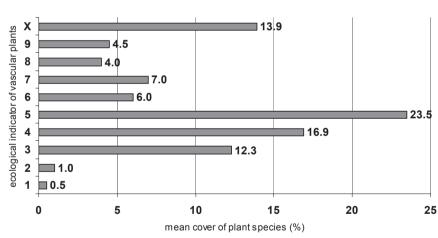


Fig. 3. Mean cover of plant species depend of light condition.



F - moisture index

Fig. 4. Mean cover of plant species depend of moisture condition.

embankment with 51% (Fig. 5). Meanwhile, *Melilotus officinalis, Pinus sylvestis, Trifolium pretense* and *Rosa canina* preferred neutral nitrogen availability (Fig. 6).

Natural habitats are strongly influenced by human activities, and most railway areas remain continuously modified in this way. These types of habitats are very common for syn-anthropical plants.



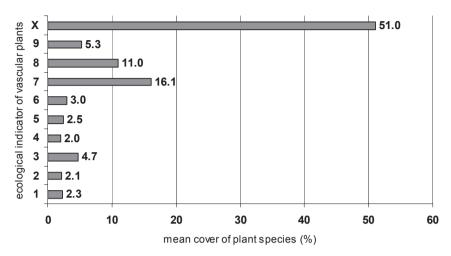


Fig. 5. Mean cover of plant species depend of acidity condition.

N - nitrogen index

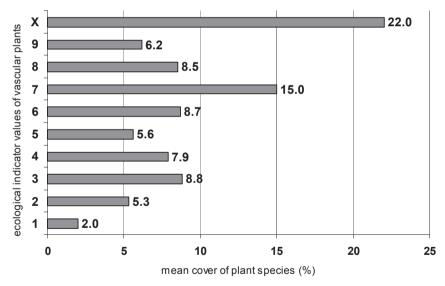


Fig. 6. Mean cover of plant species depend of nitrogen condition.

This railway terrain's habitat-specificity favours the appearance and spread of many interesting species. Destruction of vegetation in the vicinity of railway-lines and their sidings creates open localities lacking competition for newcomers from native flora. Despite the favourable habitat conditions, few introduced species flourish successfully and the majority appear ephemerically and later disappear (Piskorz, Czarna, 2006). Many authors, including Kryszak et al. (2006), have observed syn-anthropical plant domination up to 93.1% along railway-line embankments. These plants prefer full, moderate light and soil with neutral acidity. These same results were observed on the railway-line near Sokołow-Podlaski in 2010, and again in this study area. Grasses and forests plants also occur along railway-line embankments. From the floral and phyto-sociological aspects, plant species' diversity on railway-line embankments depends on succession processes and on the surrounding areas (Brandes, 2001; Kryszak et al., 2006; Święs, Majkut, 2006; Fornal-Pieniak, Wysocki, 2010). In all, 181 species were observed growing spontaneously on Lüchow railway-station sidings (Brandes, 2001), which was more than the 35 identified in Tarnów. This was due to succession process time, since Lüchow station was closed in 1976. The spectrum of living forms indicates the greater participation of hemi-cryptophytes and therophytes. Hemi-cryptophytes have dominated many railway lines in the Lüchow area (Brandes, 2001), Sokołów Podlaski (Fornal-Pieniak, Wysocki, 2010), and also in Tarnów, with participation ranging from. 41.5 to 65.7%.

Conclusion

- 1. Plants from the *Artemisietea vulgaris* class, which are characteristic in areas of human activity, dominated this study area.
- 2. Hemi-cryptophytes and therophytes had the highest percentage cover along the railwayline embankment.
- 3. The percentage cover of the plant species occurring here depended on the environmental conditions, including the moisture, acidity and nitrogen content which were available in this study area.

Translated by the authors English corrected by R. Marshall

References

Brandes, D., 2001: Die Ruderalflora der Kleinstadt Lüchow (Niedersachsen). Vascular flora of the Luchow raiway station (Lower Saxony, Germany). Braunschweiger Naturkundliche Schriften, 6, 2: 455–483.

Braun-Blanquet, J., 1951: Pflanzensoziologie, 2 Aufl., Springer Verlang, Wien, 631 pp.

- Ellenberg, H., Weber, H., Düll, R., Wirth, V., Werner, W., Paulissen, D., 1992: Zeigerwerte der Gefässpflanzen in Mitteleuropas. Scripta Geobot., 18: 1–166.
- Fornal-Pieniak, B., Wysocki, C., 2010: Flora of a non-used railway embankment near Sokolow Podlaski (in Polish). Woda–Środowisko–Obszary Wiejskie T10, 3, 31: 85–94.
- Kryszak, A., Kryszak, J., Czemko, M., Kalbarczyk, M., 2006: Vegetation of railway embankments (examples) (in Polish). Zeszyty Naukowe Uniwersytetu Przyrodniczego we Wrocławiu. Rolnictwo, 545: 157–164.
- Matuszkiewicz, J.M., 1993: Vegetation landscapes and geobotanical regions (in Polish). Prace Geogr., 158: 1–107.

Matuszkiewicz, W., 2001: Guidebook of plant communities in Poland (in Polish). PWN, Warszawa, p. 1–537.

Piskorz, R., Czarna, A., 2006: Vascular plants on active and closed railway stations (in Polish). In Wolsztyn and its surroundings. Rocznik Akademii Rolniczej w Poznaniu, Bot-Stec., 10: 137–156.

Raunkiaer, C., 1934: The life forms of plants and statistical plant geography. Clarendon, Oxford.

Święs, F., Majkut, A., 2006: Rare vascular plants on railaway areas in Sandomierska basin (Part I. North part of this region) (in Polish). Annales Universitatis Mariae Curie-Skłodowska Lublin-Polonia, 61: 19–43.